



REGIONAL SPECIALISED METEOROLOGICAL CENTRE-TROPICAL CYCLONES, NEW DELHI TROPICAL WEATHER OUTLOOK

DEMS-RSMC SPECIAL TROPICAL CYCLONES NEW DELHI DATED 04.03.2022

SPECIAL TROPICAL WEATHER OUTLOOK FOR NORTH INDIAN OCEAN (THE BAY OF BENGAL AND ARABIAN SEA) VALID FOR NEXT 120 HOURS ISSUED AT 0600 UTC OF 04.03.2022 BASED ON 0300 UTC OF 04.03.2022.

DEPRESSION OVER SOUTHWEST BAY OF BENGAL

THE DEPRESSION OVER SOUTHWEST BAY OF BENGAL MOVED NORTH-NORTHWESTWARDS WITH A SPEED OF ABOUT 15 KMPH DURING LAST 06 HOURS AND LAY CENTERED AT 0300 UTC OF TODAY, THE 4TH MARCH 2022, OVER THE SAME REGION NEAR LATITUDE 8.9°N AND LONGITUDE 82.9°E, ABOUT 180 KM EAST OF TRINCOMALEE (43418), 390 KM SOUTHEAST OF NAGAPPATTINAM (43347), 470 KM SOUTHEAST OF PUDUCHERRY (43331) AND ABOUT 530 KM SOUTH-SOUTHEAST OF CHENNAI (43279).

IT IS LIKELY TO INTENSIFY FURTHER INTO A DEEP DEPRESSION DURING NEXT 12 HOURS. IT IS LIKELY TO MOVE NORTH-NORTHWESTWARDS OFF EAST COAST OF SRI LANKA TILL 5TH MARCH MORNING AND THEN MOVE WEST-NORTHWESTWARDS TOWARDS NORTH TAMIL NADU COAST DURING SUBSEQUENT 48 HOURS.

FORECAST TRACK AND INTENSITY ARE GIVEN IN THE FOLLOWING TABLE:

| DATE/TIME(UTC) | POSITION (LAT. ⁰ N/ LONG. ⁰ E) | MAXIMUM SUSTAINED SURFACE WIND SPEED (KMPH) | CATEGORY OF CYCLONIC DISTURBANCE |
|----------------|--|---|-------------------------------------|
| 04.03.22/0300 | 8.9/82.9 | 45-55 gusting to 65 | Depression |
| 04.03.22/1200 | 10.1/82.4 | 50-60 gusting to 70 | Deep Depression |
| 05.03.22/0000 | 10.6/82.1 | 50-60 gusting to 70 | Deep Depression |
| 05.03.22/1200 | 10.9/81.8 | 50-60 gusting to 70 | Deep Depression |
| 06.03.22/0530 | 11.1/81.3 | 40-50 gusting to 60 | Depression |

THE INTENSITY OF THE SYSTEM IS T1.5. ASSOCIATED BROKEN LOW/MED CLOUDS WITH EMBEDDED INTENSE TO VERY INTENSE CONVECTION LAY OVER AREA BET LAT 6.5° N & 15.0° N AND LONG 80°E TO 88.5°E & SRILANKA. MINIMUM CLOUD TOP TEMPERATURE IS MINUS 82 DEG C.

THE ESTIMATED MAXIMUM SUSTAINED WIND SPEED IS 25 KNOTS GUSTING TO 35 KNOTS. THE SEA CONDITION IS ROUGH TO VERY ROUGH OVER SOUTHWEST BAY OF BENGAL & ADJOINING EQUATORIAL INDIAN OCEAN. THE ESTIMATED CENTRAL PRESSURE IS 1004 HPA.

REMARKS:

SEA SURFACE TEMPERATURE IS AROUND 28-29⁰C OVER SOUTHWEST AND WESTCENTRAL BOB. TROPICAL CYCLONE HEAT POTENTIAL IS AROUND 60-80 KJ/CM² OVER THE SAME REGION. THE MADDEN JULIAN INDEX (MJO) CURRENTLY LIES IN PHASE 5 WITH AMPLITUDE LESS THAN 1. IT IS LIKELY TO CONTINUE IN THE SAME PHASE FOR NEXT 2-3 DAYS WITH AMPLITUDE REMAINING LESS THAN 1. THE PHASE OF MJO IS CONDUCIVE FOR ENHANCED CONVECTION DURING NEXT 2-3 DAYS.

LOW LEVEL VORTICITY IS AROUND 150 X10⁻⁶ S⁻¹ AND LIES AROUND THE SYSTEM CENTRE. VERTICALLY, IT IS EXTENDING UPTO 500 HPA LEVEL. LOW LEVEL CONVERGENCE IS AROUND 10 X10⁻⁵ S⁻¹ OVER THE SYSTEM CENTRE. UPPER LEVEL DIVERGENCE HAS DECREASED AND IS AROUND 20 X10⁻⁵ S⁻¹ TO THE NORTHEAST OF SYSTEM CENTRE. WIND SHEAR IS MODERATE TO HIGH (15-25 KNOTS) AROUND THE SYSTEM CENTRE AND INCREASES TOWARDS TAMILNADU COAST.


UPPER TROPOSPHERIC RIDGE RUNS ALONG LAT 13DEGN, NORTH TO THE SYSTEM AREA. HENCE EAST SOUTH-EASTERLY WINDS PERSISTS OVER THE SYSTEM REGION. ASCAT WINDS SUGGEST 25-30 KTS WINDS IN THE NORTHERN SECTOR OF THE DEPRESSION.

MOST OF THE NUMERICAL MODELS INCLUDING IMD GFS, ECMWF, GEFS, NCUM (G), IMDMME, NCUM (R) AND ECMWF ENSEMBLE ARE INDICATING SLIGHT INTENSIFICATION OF THE SYSTEM DURING NEXT 12 HOURS. HOWEVER, MODELS ARE UNANIMOUS IN MOVEMENT OF THE SYSTEM TOWARDS NORTH TAMILNADU COAST DURING NEXT 48 HOURS.

IN VIEW OF ALL THE ABOVE, IT IS INFERRED THAT THE DEPRESSION OVER SOUTHWEST BOB IS LIKELY TO INTENSIFY MARGINALLY DURING NEXT 12 HOURS INTO A DEEP DEPRESSION AND MOVE NORTHWESTWARDS OFF EAST COAST OF SRILANKA TOWARDS NORTH TAMILNADU COAST DURING NEXT 48 HOURS.

THE NEXT BULLETIN WILL BE ISSUED AT 1500 UTC OF TODAY, THE 04TH MARCH, 2022.

(RK JENAMANI) SCIENTIST-F RSMC NEW DELHI

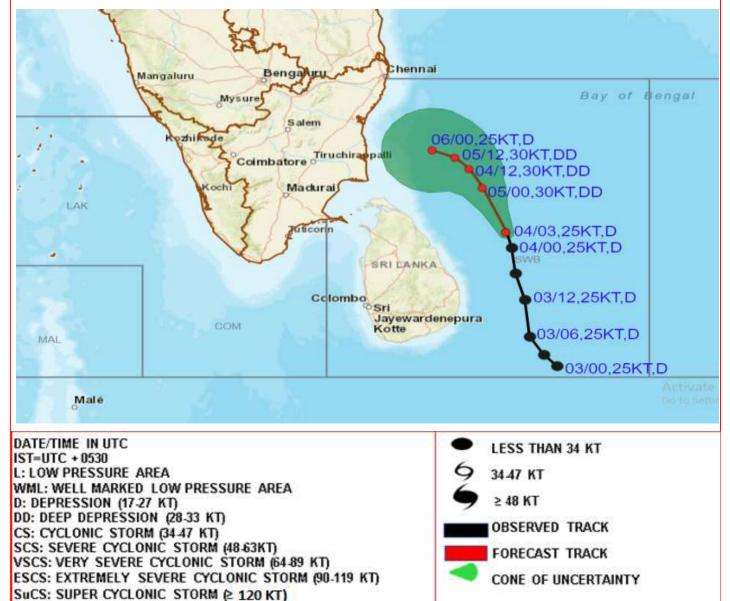


This is a guidance Bulletin for the WMO/ESCAP Panel Member countries,. Please visit respective National websites for Country specific Bulletins



OBSERVED AND FORECAST TRACK ALONGWITH CONE OF UNCERTAINTY OF DEPRESSION OVER SOUTHWEST BAY OF BENGAL BASED ON 0300 UTC OF 4th MARCH, 2022

| STATIONS | DISTANCE (KM) AND DIRECTION FROM STATIONS | | | |
|--------------|---|-------------------|-------------------|--|
| STATIONS | 04.03.22/0830 IST | 05.03.22/0530 IST | 06.03.22/0530 IST | |
| TRINCOMALEE | 185, E | 243, NNE | 280, N | |
| NAGAPATTINAM | 398, SE | 252, E | 168, ENE | |
| PUDUCHERRY | 480, SE | 292, ESE | 188, ESE | |
| CHENNAI | 535, SSE | 329, SSE | 236, SSE | |





≥ 64 (≥118)

OBSERVED AND FORECAST TRACK ALONGWITH QUADRANT WIND DISTRIBUTION OF DEPRESSION OVER SOUTHWEST BAY OF BENGAL BASED ON 0300 UTC OF 4th MARCH, 2022

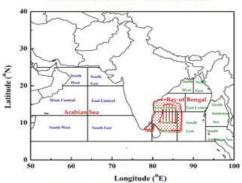
| | En l | | |
|---|--|--|--|
| | and and | Chennai | |
| Manga | luru Bengaluru | | |
| (Ye | Mysure | Bay of Bengal | |
| | Salem A | | |
| · | ozhikode | 06/00.25KT,D | |
| 1 | Tiruchironal | | |
| | Coimbatore | 04/12,30KT,DD | |
| 1 A A A A A A A A A A A A A A A A A A A | Kochi | 05/00,30KT,DD | |
| LAK | Leni | 00/00,0011,00 | |
| | 1 min | | |
| | afticorin A | 04/03,25KT,D | |
| | | 04/00,25KT,D | |
| <u> </u> | SR | I LANKA | |
| | | | |
| | Colombo | | |
| | COM Ja | otte | |
| MAL | and the second sec | 03/06,25KT,D | |
| | | 03/00,25KT,D | |
| | | | |
| Malé | | | |
| 0 | | | |
| | | | |
| DATE/TIME IN UTC IST=UTC + 0530 | | LESS THAN 34 KT 6 34.47 KT | |
| L: LOW PRESSURE AREA | N DDECOUDE ADEA | | |
| WML: WELL MARKED LOV D: DEPRESSION (17-27 KT | | OBSERVED TRACK | |
| DD: DEEP DEPRESSION (| 28-33 KT) | CONE OF UNCERTAINTY | |
| CS: CYCLONIC STORM (34 SCS: SEVERE CYCLONIC | STORM (48-63KT) | AREA OF MAXIMUM SUSTAINED WIND SPEED: 28-33 KT (52-61 KMPH) | |
| | LONIC STORM (64-89 KT) RE CYCLONIC STORM (90-119 KT) | 34-49 KT (62-91 KMPH) | |
| SuCS: SUPER CYCLONIC | | 50-63 KT (92-117 KMPH) ≥ 64 KT (≥118 KMPH) | |
| | ΙΜΡΑΓΤΟ | VER THE SEA | |
| MSW (knot/kmph) | Impact | Action | |
| 28-33 (52-61) | Very rough seas | Total suspension of fishing operations | |
| 34-49 (62-91) | High to very high seas | Total suspension of fishing operations | |
| 50-63 (92-117) | Very high seas | Total suspension of fishing operations | |

Phenomenal Total suspension of fishing operations

Fishermen Warning for North Indian Ocean

INDIA METEOROLOGICAL DEPARTMENT FISHERMAN WARNING FOR BAY OF BENGAL AND ARABIAN SEA





DAY-3-: 06.03.2022/0600 UTC TO 07.03.2022/0600 UTC

